

101 W. COMMERCE ST. SAN ANTONIO, TEXAS



LOCATION:	The property is located in the heart of Downtown San Antonio.
	The property sits on the northwest corner of W. Commerce and N.
	Main Avenue.

SIZE: Approximately 7,863 square foot two story building with additional basement space of approximately 1,248 square feet on .077 +/- acres of land

UTILITIES: Electricity: Available

Sewer: Available

Water: Available

Gas: Available

Prospective buyers should retain an independent engineer to verify the location, accessibility, and available capacity of all utilities.



ZONING:	Downtown District, San Antonio		
	Prospective buyers should the appropriate governin		tted uses for this property with
FLOOD PLAIN:	The Federal Emergency Management Agency maps do not indicate any floodplain on the site.		
EASEMENTS:	None.		
DEED RESTRICTIONS:	None of Record.		
DEMOGRAPHICS:	2023 ESRI Estimates	Population	Average Household Income

Estimates	Population	Income
1-mile radius	14,365	\$73,235
3-mile radius	141,034	\$64,671
5-mile radius	$344,\!305$	\$69,734

Source: U.S. Bureau of the Census, 2020 Census of Population and Housing. ESRI forecasts for 2023 and 2028.

POTENTIAL

USES: This property would suit a variety of commercial uses including restaurant, bar, office, mixed use, and other commercial uses.

INVESTMENT: Contact Broker

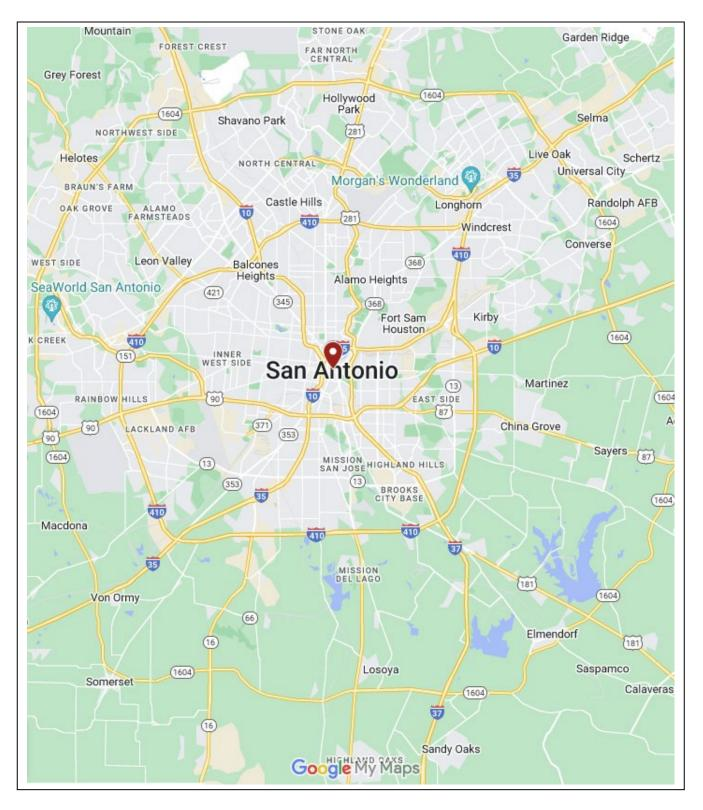
□ The property is also one block away from the new apartment project called, "300 Main."

FOR INFORMATION CONTACT: MATT HOWARD OR ELDON ROALSON, CCIM Phone: (210) 496-5800 · Email: <u>eldon@roalson.com/mhoward@roalson.com</u>

www.roalson.com

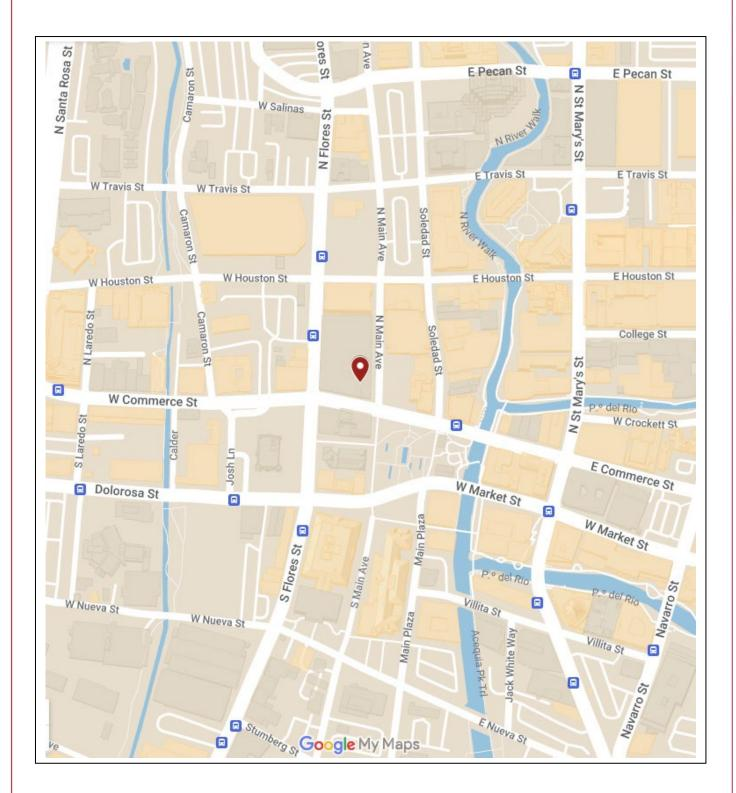


Location Map





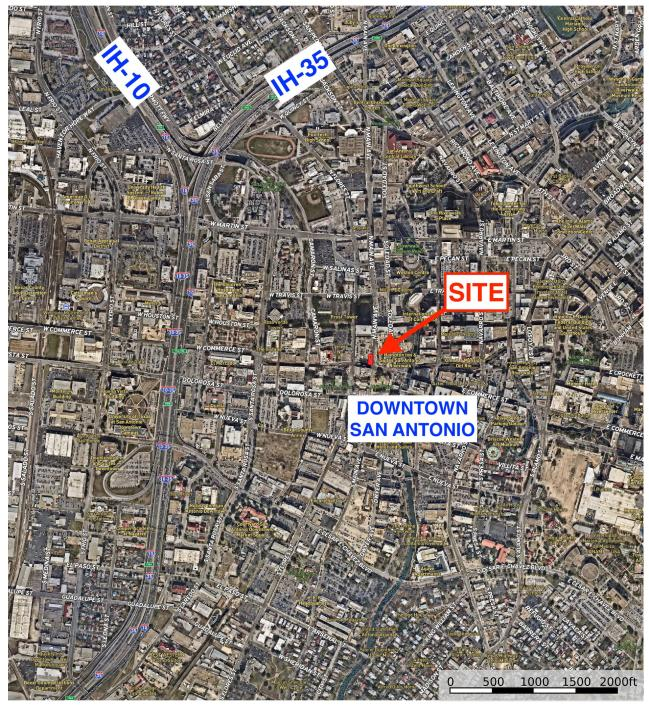
Area Map





Aerial Map

Texas, AC +/-



D Boundary

Matt Howard mhoward@roalson.com



The information contained herein was obtained from sources deemed to be reliable. Land id™ Services makes no warranties or guarantees as to the completeness or accuracy thereof.



Aerial Map

Texas, AC +/-



D Boundary

Matt Howard mhoward@roalson.com



nation contained herein was obtained from semed to be reliable. ' Services makes no warranties or guarante completeness or accuracy thereof.



Aerial Map

Texas, AC +/-



D Boundary

Matt Howard mhoward@roalson.com



nerein was obtained from warranties or guara



Exterior





Interior







DEMOGRAPHIC OVERVIEW

August 28, 2023

	1.0 Miles:	3.0 Miles:	5.0 Miles:
Population			
2020 Census	13,358	141,503	349,463
2023 Estimate	14,365	141,034	344,305
5 Year Projection	15,947	142,655	340,571
Households			
2020 Census	5,076	53,205	125,770
2023 Estimate	5,877	54,655	126,949
5 Year Projection	7,079	57,427	128,909
2023 Population by Race			
White	48.6%	40.8%	40.9%
Black	9.5%	6.0%	5.7%
Asian or Pacific Islander	2.3%	1.3%	1.1%
American Indian	1.1%	1.6%	1.5%
2023 Population by Ethnicity			
Hispanic Origin	57.9%	76.6%	78.2%
2023 Total Housing Units			
Owner-Occupied	1,089	24,028	65,540
Renter-Occupied	4,788	30,627	61,409
Average Household Size	1.65	2.41	2.60
2023 Household Income			
Income \$ 0 - \$15,000	23.0%	19.5%	17.5%
Income \$ 15,000 - \$24,999	11.8%	13.7%	12.9%
Income \$ 25,000 - \$34,999	7.8%	11.3%	12.0%
Income \$ 35,000 - \$49,999	10.3%	13.4%	14.0%
Income \$ 50,000 - \$74,999	15.9%	16.4%	17.1%
Income \$ 75,000 - \$99,999	11.1%	9.4%	9.5%
Income \$ 100,000 - \$149,999	9.2%	8.7%	9.0%
Income \$ 150,000 - \$199,999	5.3%	3.7%	3.6%
Income \$200,000 +	5.6%	3.7%	4.5%
Average Household Income	\$73,235	\$64,671	\$69,734
Median Household Income	\$44,868	\$39,978	\$42,039
Per Capita Income	\$33,380	\$25,483	\$26,048

Source: U.S. Bureau of the Census, 2020 Census of Population and Housing. ESRI forecasts for 2023 and 2028.

PROPERTY DISCLOSURE STATEMENT

As to the subject property, Roalson Interests, Inc. ("Broker") makes no warranties, representations or guarantees regarding the structural integrity, soundness or suitability, for any purpose, of any improvements which may be located on the property. Furthermore, Broker makes no warranties, representations or guarantees regarding any prior uses of the property or the nature and condition of the property, including, without limitation, (1) the water, soil and geology and the existence of any environmental hazards or conditions thereon (including, but not limited to, the presence of underground storage tanks, asbestos, radon, contaminated soil or hazardous substances), or the property's compliance with any applicable laws rules or regulations regarding such substances; and (2) the compliance of the property or its operation (past, present or future) with any building codes, laws, ordinances or regulations of any government or other body.

Broker does not have the technical expertise to either determine whether any improvements are in compliance with ADA requirements or to advise a principal on the requirements of the ADA. You are advised to contact an attorney, contractor, architect, engineer or other qualified professional of your own choosing to determine to what degree, if at all, ADA impacts the subject property.

Regarding the above items, any potential PURCHASER will rely solely on its own investigation of the property. Any information provided or to be provided, with respect to the property by Broker was obtained from sources deemed reliable but is in no way warranted or guaranteed by Broker. Broker has not made any independent investigation or verification of such information, and does not make any representations as to the accuracy or completeness of such information.

> BROKER: ROALSON INTERESTS, INC. 2338 NORTH LOOP 1604 W., BUILDING 2, SUITE 206 SAN ANTONIO, TEXAS 78248



Information About Brokerage Services



Texas law requires all real estate license holders to give the following informa•on about brokerage services to prospec•ve buyers, tenants, sellers and landlords.

TYPES OF REAL ESTATE LICENSE HOLDERS:

- A BROKER is responsible for all brokerage ac•vi•es, including acts performed by sales agents sponsored by the broker.
- A SALES AGENT must be sponsored by a broker and works with clients on behalf of the broker.

A BROKER'S MINIMUM DUTIES REQUIRED BY LAW (A client is the person or party that the broker represents):

- · Put the interests of the client above all others, including the broker's own interests;
- · Inform the client of any material informa on about the property or transac on received by the broker;
- · Answer the client's quesions and present any offer to or counter-offer from the client; and
- · Treat all pares to a real estate transace on honestly and fairly.

A LICENSE HOLDER CAN REPRESENT A PARTY IN A REAL ESTATE TRANSACTION:

AS AGENT FOR OWNER (SELLER/LANDLORD): The broker becomes the property owner's agent through an agreement with the owner, usually in a wri©en lis•ng to sell or property management agreement. An owner's agent must perform the broker's minimum du•es above and must inform the owner of any material informa•on about the property or transac•on known by the agent, including informa•on disclosed to the agent or subagent by the buyer or buyer's agent. An owner's agent fees are not set by law and are fully nego•able.

AS AGENT FOR BUYER/TENANT: The broker becomes the buyer/tenant's agent by agreeing to represent the buyer, usually through a wri©en representa•on agreement. A buyer's agent must perform the broker's minimum du•es above and must inform the buyer of any material informa•on about the property or transac•on known by the agent, including informa•on disclosed to the agent by the seller or seller's agent. A buyer/tenant's agent fees are not set by law and are fully nego•able.

AS AGENT FOR BOTH - INTERMEDIARY: To act as an intermediary between the pares the broker must first obtain the wri©en agreement of *each party* to the transacon. The wri©en agreement must state who will pay the broker and, in conspicuous bold or underlined print, set forth the broker's obligaons as an intermediary. A broker who acts as an intermediary:

- Must treat all pares to the transace on impareally and fairly;
- May, with the parles' wricen consent, appoint a different license holder associated with the broker to each party (owner and buyer) to communicate with, provide opinions and advice to, and carry out the instrucous of each party to the transacous.
- Must not, unless specifically authorized in wriong to do so by the party, disclose:
 - o that the owner will accept a price less than the wri©en asking price;
 - o that the buyer/tenant will pay a price greater than the price submi©ed in a wri©en offer; and

• any confiden•al informa•on or any other informa•on that a party specifically instructs the broker in wri•ng not to disclose, unless required to do so by law.

AS SUBAGENT: A license holder acts as a subagent when aiding a buyer in a transacon without an agreement to represent the buyer. A subagent can assist the buyer but does not represent the buyer and must place the interests of the owner first.

TO AVOID DISPUTES, ALL AGREEMENTS BETWEEN YOU AND A BROKER SHOULD BE IN WRITING AND CLEARLY ESTABLISH:

- The broker's dues and responsibilies to you, and your obligaeons under the representaeon agreement.
- Who will pay the broker for services provided to you, when payment will be made and how the payment will be calculated.

LICENSE HOLDER CONTACT INFORMATION: This no•ce is being provided for informa•on purposes. It does not create an obliga•on for you to use the broker's services. Please acknowledge receipt of this no•ce below and retain a copy for your records.

Roalson Interests, Inc.	0338503		(210)496-5800
Licensed Broker /Broker Firm Name or Primary Assumed Business Name	License No.	Email	Phone
Designated Broker of Firm Eldon Roalson	License No. 214067	Email eldon@roalson.com	Phone (210)445-5858
Licensed Supervisor of Sales Agent/	License No.	Email	Phone
Associate Matthew Howard	603462	mhoward@roalson.com	(210)865-4411
Sales Agent/Associate's Name	License No.	Email	Phone

Buyer/Tenant/Seller/Landlord Initials

Date

Regulated by the Texas Real Estate Commission

Informa•on available at www.trec.texas.gov